LONDONDERRY TOWNSHIP

Dauphin County, Pennsylvania

Chesapeake Bay Pollutant Reduction Plan

September 2017

HRG Project No. R001068.0436



AN EMPLOYEE-OWNED COMPANY

Chesapeake Bay Pollutant Reduction Plan

LONDONDERRY TOWNSHIP

DAUPHIN COUNTY, PENNSYLVANIA

TABLE OF CONTENTS

Introduct	ion2
Section A	: Public Participation3
Section B	: Mapping4
Section C	: Pollutants of Concern
Section D	: Determine Existing Loading for Pollutants of Concern
D.1	Parsed Area Calculation
D.2	Existing Pollutant Load Calculation
D.3	Existing Pollutant Loading Adjustment for Previously Implemented BMPs8
Section E	: BMPs to Achieve the Required Pollutant Loading Reductions9
E.1	Required Pollutant Reduction Calculation9
E.2	Proposed BMPs1C
E.3	BMP Project Descriptions
E.4	BMP Project Location Evaluation
Section F	: Funding Mechanisms
Section G	: BMP Operations and Maintenance (O&M)14
APPENDI	(A
APPENDI	(В
APPENDI	(C
APPENDI	(D
APPENDI)	(E

INTRODUCTION

Londonderry Township discharges stormwater to surface waters located within the Chesapeake Bay Watershed and is therefore regulated by PAG-13 General Permit, Appendix D (nutrients and sediment in stormwater discharges to waters in the Chesapeake Bay Watershed). The Township also has watershed impairments regulated by PAG-13 General Permit, Appendix E (nutrients and/or sediment in stormwater discharges to impaired waterways). This Chesapeake Bay Pollutant Reduction Plan (CBPRP) was developed in accordance with both PAG-13 requirements and documents how the Township intends to achieve the pollutant reduction requirements listed in the Pennsylvania Department of Environmental Protection (PADEP) Municipal MS4 Requirements Table¹.

This document was prepared following the guidance provided in the PADEP National Pollutant Discharge Elimination System (NPDES) Stormwater Discharges from Small Municipal Separate Storm Sewer Systems Pollutant Reduction Plan (PRP) Instructions².

General Information				
Permittee Name: Londonderry Township	NPDES Permit No.: PAG133547			
Mailing Address: 783 S Geyers Church Road	Effective Date: 5/1/13			
City, State Zip: Middletown, PA 17057	Expiration Date: 4/30/18			
MS4 Contact Person: Tyler Erb	Renewal Due Date: 11/1/17			
Title: Township MS4 Coordinator	Municipality: Londonderry Township			
Phone: 717-944-1803	County: Dauphin			
Email: terb@londonderrypa.org	Consultant Name: Herbert, Rowland & Grubic, Inc.			
Co-Permittees (if applicable): N/A	Consultant Contact: Erin Letavic, P.E. 369 East Park Drive Harrisburg, PA 17109 (717) 564-1121 eletavic@hrg-inc.com			

Londonderry Township is a small MS4 Community currently in its second permit term. The Township is approximately 15-percent developed and has 2,112.7 acres of Urbanized Area (UA) according to the United States Census Bureaus' 2010 census.

Londonderry Township is located in the Conewago Creek, Swatara Creek-Susquehanna River, and Laurel Run-Susquehanna River HUC-12 watersheds. The Conewago Creek and Swatara Creek-Susquehanna River watersheds have been classified as impaired by PADEP. The Pollutant Reduction Plan (PRP) requirements for these impaired watersheds are included within this CBPRP.

¹ PADEP, MS4 Requirements Table (Municipal) (rev. 5/9/2017)

² PADE PRP Instructions; Document #3800-PM-BCW0100k (rev. 3/2017)

SECTION A: PUBLIC PARTICIPATION

A complete copy of this CBPRP was made available for the public to review at the Londonderry Township municipal office from August 1, 2017 to August 31, 2017. The availability of the document was publicized on the Township website for 30 days and published in *The Patriot News* on August 1, 2017. The published public notice contained a brief description of the plan, the dates and locations at which the plan was available for review by the public, and the length of time provided for the receipt of comments. Copies of the public notice as posted on the Township website and published in *The Patriot News* are included in Appendix A.

Written comments were accepted for 30 days following the publication date of the public notice, however no public comments were received. Therefore, no public comment documentation is included in Appendix A. Additionally, as no public comments were received, a record of consideration is also not included within this report.

The information contained in this report was presented to the public during the regularly scheduled Londonderry Township Board of Supervisor's meeting held on August 7, 2017. Comments and questions regarding the CBPRP were received during the public presentation. A copy of CBPRP presentation and the meeting minutes are included in Appendix A.

SECTION B: MAPPING

The Londonderry Township CBPRP Planning Area Map depicts the Township's regulated outfalls and it's contributing Municipal Separate Storm Sewer System (MS4) as required under MCM #3, BMPs 2 and 3 of the PAG-13. In addition to the MS4 infrastructure (inlets, pipes, outfalls, existing BMPs), the MS4 Map also shows the CBPRP planning areas, UA boundary, impaired streams (color-coded by impairment) watersheds boundaries, and proposed BMP locations.

The Township's Land Use Map was developed using the most recent National Land Cover Database³. The majority of the Township is agricultural or undeveloped. The portions of the Township that are developed are generally located along the major transportation thoroughfares. Small pockets of development are also located in the northwestern and southeastern portions of the municipality. The area of high-intensity development located on the island in the Susquehanna River is the Three Mile Island (TMI) nuclear generation station. TMI is not included within the Township UA boundary.

³ Multi-Resolution Land Characteristics (MRLC) Consortium, National Land Cover Database 2011 (NLCD 2011)

SECTION C: POLLUTANTS OF CONCERN

The pollutants of concern for Londonderry Township were determined by referencing the PADEP MS4 Municipal Requirements Table⁴ (Table 1). The applicable section of this table is included for reference in Appendix C.

Table 1. Pollutants of Concern

Planning Are (Watershed)	Impaired Downstream Water	Pollutants of Concern
CBPRP	Chesapeake Bay Nutrients/ Sediment	Appendix D - Nutrients, Siltation (4a)
Conewago Creek- Susquehanna River	Unnamed Tributaries to Conewago Creek; Conewago Creek; Lynch Run	Appendix E - Nutrients, Organic Enrichment/Low D.O.; Siltation, Suspended Solids (4a)
Swatara Creek- Susquehanna River	Unnamed Tributaries to Swatara Creek; Iron Run	Appendix E - Nutrients, Organic Enrichment/Low D.O.; Siltation, Suspended Solids (4a)

⁴ PADEP, MS4 Requirements Table (Municipal) (rev. 5/9/2017)

SECTION D: DETERMINE EXISTING LOADING FOR POLLUTANTS OF CONCERN

D.1 Parsed Area Calculation

In order to calculate the actual pollutant loads applicable to the Londonderry Township MS4, the PRP instructions allow areas that do not drain to the MS4 and areas that are already covered by an NPDES permit to be removed from the planning area through the parsing process⁵.

Therefore, the following areas were removed from the CBPRP and PRP planning areas:

- **PennDOT Roadways/PA Turnpike** The estimated pollutant load from stormwater runoff generated by PennDOT roadways and the portion of the Pennsylvania Turnpike located within the Township was parsed from the existing pollutant base load, as PennDOT and the Turnpike Commission maintain their own MS4 permits to account for stormwater runoff generated from their facilities.
- Direct Discharge Areas Direct discharge areas are areas in which stormwater runoff does not enter the MS4. As a significant portion of Londonderry Township's municipal boundaries are waterways, the Conewago Creek to the south, and the Swatara Creek and Susquehanna River to the west, there are multiple areas throughout the Township that drain directly to one of these waterways or their tributaries. These areas were removed from the Township planning areas.

A summary of parsed area removed from the Township planning areas is shown in Tables 2A – C. Parsed areas are shown on the CBPRP Planning Area Map (Appendix B) and supporting calculations for the pollutant loads associated with each parsed area are included in Appendix D.

Planning Area	Urbanized Area (acres)	
CBPRP	2,113	
Parsed Areas (PennDOT Roadways)	- 135	
Parsed Areas (Direct Drainage)	- 752	
Adjusted Planning Area	1,226	

Table 2A. Parsed Area Summary – CBPRP Planning Area

Table 2B. Parsed Area Summary – Conewago Creek Planning Area

Planning Area	Urbanized Area (acres)
Conewago Creek Watershed	839
Parsed Areas (PennDOT Roadways)	- 90
Parsed Areas (Direct Drainage)	- 277
Adjusted Planning Area	472

⁵ PADEP - PRP Instructions, Attachment A: Parsing Guidelines for MS4s in Pollutant Reduction Plans (rev. 3/2017)

Table 2C. Parsed Area Summary – Swatara Creek Planning Area

Planning Area	Urbanized Area (acres)
Swatara Creek Watershed	1,105
Parsed Areas (PennDOT Roadways)	- 41
Parsed Areas (Direct Drainage)	- 475
Adjusted Planning Area	589

D.2 Existing Pollutant Load Calculation

The existing pollutant loadings were calculated using the Simplified Method⁶. In accordance with this method, the adjusted UA from Tables 2A - C was multiplied by the percent pervious and impervious land use values for Londonderry Township listed in the Statewide MS4 Land Cover Estimates guidance document from PADEP⁷. This calculation determined the acres of impervious and pervious land within each planning area. The impervious and pervious acreages were then multiplied by the Developed Land Loading Rates for Dauphin County⁸ to determine the total existing pollutant load attributed to the Township. The existing pollutant loading was determined for the CBPRP planning area as well as for each impaired watershed (PRP planning areas).

As stated previously in Section C, the pollutants of concern are TSS, TN, and TP; however, it is presumed that within the overall Bay watershed, the TP and TN goals will be achieved when the permit-required sediment reduction is achieved. Therefore, only the TSS pollutant loading was calculated (Table 3). Detailed pollutant load calculations are provided in Appendix D.

Planning Area	UA (acres)	Regulated Pollutant Load TSS (lbs/yr)
Swatara Creek PRP	589	279,375
Conewago Creek PRP	472	254,202
CBPRP	1,226	638,308

Table 3. Pollutant Loading for Londonderry Township Planning Areas

As the Swatara Creek and Conewago Creek PRP planning areas are located within the overall CBPRP planning area, the pollutant loads associated with these impaired watershed planning areas are a portion of, and not in addition to, the CBPRP planning area pollutant load.

⁶ PADEP PRP Instructions - Attachment C "Chesapeake Bay PRP Example Using DEP Simplified Method"

⁷ PADEP - Statewide MS4 Land Cover Estimates

⁸ PADEP - PRP Instructions, Attachment B: Developed Land Loading Rates for PA Counties (rev. 3/2017)

D.3 Existing Pollutant Loading Adjustment for Previously Implemented BMPs

Londonderry Township contains various BMPs that have been installed previously and continue to function as designed. These existing BMPs treat over 100 acres of UA and are being claimed as credit towards reducing the existing baseline pollutant loading. The municipally-owned BMPs are maintained by public works staff and the Township MS4 Environmental Coordinator and are inspected monthly. Privately owned BMPs located within the Township are maintained in accordance with O&M agreements recorded with the land development plan. These BMPs are inspected annually by the Township MS4 Environmental Coordinator.

The pollutant loading reduction for existing BMPs (Table 4) were calculated in terms of pounds per year using PADEP's standard BMP Effectiveness Values⁹. Additional information on existing BMPs is provided in Appendix D. The locations of existing BMPs are shown on the CBPRP Planning Area Map (Appendix B).

Planning Area	Pollutant Load TSS (lbs/yr)	Installed BMP Reduction TSS (lbs/yr)	Adjusted Pollutant Load TSS (lbs/yr)
CBPRP	638,308	93,436	544,872
Swatara Creek PRP	279,375	58,191	221,184
Conewago Creek PRP	254,202	35,246	218,956

Table 4: Adjusted Baseline Load Summary

⁹ PADEP Document 3899-PM-BCW0100M, NPDES Stormwater Discharges from Small MS4s, BMP Effectiveness Values (5/2015)

SECTION E: BMPS TO ACHIEVE THE REQUIRED POLLUTANT LOADING REDUCTIONS

E.1 Required Pollutant Reduction Calculation

Londonderry Township discharges stormwater to surface water located within the Chesapeake Bay Watershed and is, therefore, regulated by PAG-13 General Permit, Appendix D (nutrients and sediment in stormwater discharges to waters in the Chesapeake Bay watershed). The pollutants of concern for Appendix D are TSS, TP, and total nitrogen (TN) with required loading reductions of 10-percent, 5-percent, and 3-percent, respectively. However, as stated previously, it is presumed that within the overall Bay watershed, the TP and TN goals will be achieved when a 10-percent reduction in sediment is achieved10. Therefore, only the required 10-percent TSS reduction is calculated herein as a requirement for planning area load reductions (Table 5). The pollutant load reduction requirements listed below take into account adjustments to baseline loading from the parsed areas and existing BMPs discussed in Section D.

Table 5: Required Pollutant Load Reduction Goals – CBPRP Planning Area

Planning Area	UA (acres)	Required Load Reduction TSS (Ibs/yr)
CBPRP	1,226	54,487

In addition to meeting the PAG-13 General Permit, Appendix D requirements listed in Table 5, two watersheds within Londonderry Township, Swatara Creek and Conewago, have impairments regulated by PAG-13 General Permit, Appendix E (nutrients and/or sediment in stormwater discharges to impaired waterways). Appendix E siltation impairments require a minimum 10-percent reduction in sediment load. The pollutant load reduction requirements listed below take into account adjustments to baseline loading from the parsed areas and existing BMPs discussed in Section D. The planning areas associated with each of these impaired waters are shown on the CBPRP Planning Area Map (Appendix B).

Table 6: Required Pollutant Load Reduction Goals – PRP Planning Areas

Planning Area	UA (acres)	Required Load Reduction TSS (lbs/yr)
Swatara Creek PRP	589	22,118
Conewago Creek PRP	472	21,896

As stated previously, the load reduction requirements for each impaired watershed planning areas are included as a portion of, and not in addition to, the CBPRP pollutant load reduction. Of the total CBPRP Planning area required sediment load reduction (54,487 lbs/yr), at least 41-percent (22,118 lbs/yr) must be achieved within the Swatara Creek planning area, and 40-percent (21,896 lb/yr) must be achieved within the Conewago Creek planning area. The remaining 19-percent (10,473 lb/yr) may be achieved anywhere within the CBPRP planning area.

¹⁰ PADEP – PRP Instruction, Document #3800-PM-BCW0100k (rev. 3/2017)

E.2 Proposed BMPs

The following section outlines the BMP implementation strategy developed to achieve the required pollutant load reduction goals stated in Section E.1. The proposed BMPs were determined through discussions with municipal staff, in-field site assessments, and public outreach meetings.

A summary of the type and scale of BMP projects included in the pollutant reduction strategy is listed in Table 7. The pollutant loading reductions for each proposed BMP were calculated in terms of pounds per year using PADEP's standard BMP Effectiveness Values¹¹. Complete calculations for the anticipated pollutant load reductions for each BMPs listed below is provided in Appendix E.

Proj Site	BMP ID	ВМР Туре	Planning Area	Length (ft)	Drainage Area (acres)	Load Reduction TSS (Ibs/yr)
	BMP-1	Bioswale A Restoration	CBPRP/	350	8.0	3,658
Former Davis		Bioswale B Restoration	Conewago Creek	350	10.0	4,572
Greenhouse		Conewago Creek Stream Restoration	CBPRP/ Conewago Creek	1,000	n/a	44,880
Township Fire Station	BMP-2	Detention Basin Retrofit	CBPRP/ Swatara Creek	100	2.5	1,157
Hills of Waterford	BMP-3	Detention Basin Retrofit	CBPRP/Swatara Creek	130	6.5	3,009
Total					57,276	

Table 7: Londonderry Township Proposed BMP Summary

E.3 BMP Project Descriptions

Londonderry Township has an active environmental department that works closely with the public works department, investigates and responds to citizen stormwater concerns, and conducts regular inspections of the Township MS4, existing BMPs, and streams. Therefore, it is anticipated that during the permit term, the MS4 Environmental Coordinator may discover other opportunities to implement BMPs elsewhere in the Township. When this occurs, the potential projects will be evaluated in terms of cost, pollutant load reduction potential, and ease of implementation. If it is determined that a different BMP project will achieve the pollutant load reduction requirements outlined in Section E.1, in a more cost-effective manner or otherwise provide additional benefit to the Township, the Township may opt to replace the BMP projects listed below with the new project. If this occurs, site plans, design details, and pollutant load reduction calculations for each newly proposed project will be documented in the Annual Status Reports.

The following BMP strategy outlines the type and scale of BMPs that are required to meet the Township's pollutant load reduction goal. The proposed BMP projects described below are conceptual and have not been fully designed. These projects are intended for planning purposes only. The proposed projects have been evaluated in terms of preliminary feasibility and estimated pollutant load reductions in order to meet the goals of this plan.

¹¹ PADEP Document 38-99-PM-BCW0100M, NPDES Stormwater Discharges from Small MS4s, BMP Effectiveness Values (5/2015)

Former Davis Greenhouse Bioswale - The Township is exploring the possibility of working with the land owners or purchasing the land previously operated as the Davis Greenhouse. This site is located in the southeastern portion of the Township between Hoffer Road and the Conewago Creek. In addition to bordering the Conewago Creek, this site also contains two small unnamed tributary streams which have been partially filled in. This project proposes to retrofit the former tributary streams into bioswales. The bioswales will utilize the existing natural drainage pathways at the site. From the site topography, it is estimated that the bioswale on the west side of the site (proposed Bioswale A) will receive drainage from approximately 8 acres and the bioswale on the east side of the site (proposed Bioswale B) will received drainage from approximately 10 acres.

The existing channels will be retrofitted into bioswales through the addition of amended soil media (compost/soil mix) to facilitate infiltration, and lined with an assortment of native plantings to assist in the filtration of pollutants. The bioswales will be designed to infiltrate the anticipated runoff volume from the 2-year storm. As the majority of annual precipitation comes from frequent, small rain events, the bioswales are anticipated to provide significant water quality improvement by infiltrating and filtering nearly all of this runoff. During heavier storm events that exceed the bioswale's infiltration capacity, the bioswales improve water quality by infiltrating the "first flush" of storm water runoff. The first flush is the initial surface runoff of a rainstorm which generally has a higher concentration of pollutants when compared to runoff from the remainder of the storm. After the initial runoff is trapped by the bioswale for infiltration, the bioswale plantings will provide some filtration for any additional runoff conveyed by the bioswale to the Conewago Creek rather than infiltrated.

Former Davis Greenhouse/Conewago Creek Stream Restoration – The approximately 3,000-foot stretch of the Conewago Creek that stretches from East Harrisburg Pike (Rt 230) east to the municipal boundary will be evaluated to determine the best locations stream restoration. It is anticipated that several sections of the stream, totaling approximately 1,000 feet, will be restored. The stream restoration will include both structural repairs (as needed), in-stream stream calming measures (rock vanes, wing deflectors, etc.) to decrease water velocity and direct stream flow away from eroding streambanks. The structures will be constructed of natural materials such as rock, root wads, and logs. If needed, additional plantings will be added to areas in which the existing riparian buffer is in poor condition. Buffer rehabilitation will include the removal and replacement of dead and diseased vegetation, as well as the addition of new plantings to provide further streambank stabilization. The exact number and locations for structural and in-stream structures, and riparian planting areas will be determined during engineering design of the project. The Township anticipates partnering with neighboring municipalities and private property owners to complete this project.

Basin Retrofits – Two existing detention basins in the Swatara Creek PRP Planning Area are proposed for basin retrofits, the Londonderry Township Fire Station basin, and the Hills of Waterford residential community basin. As currently constructed, these detention basins receive, temporarily hold, and discharges stormwater at a controlled rate. While this can provide rate and volume control, the basins offer only a limited water quality benefit. The only water quality benefit is realized through minimal infiltration. This project proposes to retrofit the existing basins with bioretention features to transform the basins from a simple catch, store, and release ponds into a BMPs which will provide infiltration and improved sediment and nutrient removal capabilities. These benefits are achieved by extending the storage time by modifying the structure, improving soil conditions to allow for greater infiltration rates, and naturalizing the basins with native and/or wetland plant species.

The extent and nature of the retrofits will rely on the results of future engineering investigations, however for modeling purposes, the load reduction attributed to the basin retrofits were calculated by applying the standard bioretention removal efficiency to only the portion of the stormwater runoff not currently being treated by the basins. Therefore the pollutant load reduction attributed to a basin retrofit is slightly lower than the pollutant load reduction of a similarly-sized new bioretention basin.

Table 8: BMP Implementation Schedule

Proj Site	BMP ID	ВМР Туре	Permitting & Engineering Design (Permit Year)	Construction/Reporting (Permit Year)
		Bioswale A Restoration		
Former Davis	BMP-1	Bioswale B Restoration	1	2/3
Greenhouse		Conewago Creek Stream Restoration		
Township Fire Station	BMP-2	Detention Basin Retrofit	1	1
Hills of Waterford	BMP-3	Detention Basin Retrofit	3	4

E.4 BMP Project Location Evaluation

Only two of the proposed BMP projects are located within the Swatara Creek Watershed. It is understood that this does not meet the Swatara Creek PRP planning area pollutant load reduction requirement. However, during evaluation of the impaired streams located within the Swatara Creek PRP planning area, it was not feasible to develop projects within the UA drainage area to these streams that would provide a meaningful benefit to the streams. The portion of the impaired unnamed tributary to the Swatara Creek located just north of the Turnpike, has already been restored by the PA Turnpike Commission during a recently completed stream/wetland restoration project (Ex-10). Only a small fraction of the Township UA drains to Iron Run, the other impaired stream within the Swatara Creek PRP Planning area. The approximately 300 feet of Iron Run within the Township UA is not in need of stream restoration. As both the Conewago Creek and Swatara Creek watersheds drain to the same downstream waterway (Susquehanna River), the downstream waters will received the same amount of sediment reduction benefit regardless of which watershed the BMP projects are located within Londonderry Township.

SECTION F: FUNDING MECHANISMS

Funding for the design and construction of the BMPs proposed herein will be funded through a variety of sources including the Township's General Fund, available grants, and public donation of materials and manpower.

SECTION G: BMP OPERATIONS AND MAINTENANCE (O&M)

Once implemented, the BMPs outlined in this plan will be operated and maintained by Township Staff and inspected regularly by the Township MS4 Coordinator to ensure that they continue to produce the expected pollutant reductions. The O&M activities will be reported in the Annual MS4 Status Reports submitted in accordance with the General Permit.

The O&M activities and schedule for each BMP will be developed during the design phase. A general summary of the O&M activities involved with each BMP type and the frequency at which O&M activities will occur are as follows:

- Stream Restoration
- Operation and maintenance requirements for the streambank stabilization and buffer restoration projects include:
- Ensure disturbed areas are kept free of foot and/or vehicular traffic until full stabilization has occurred.
- Regular watering of plantings during the first growing season. Planting in the fall may reduce the need for additional watering.
- Conduct monthly site visits to ensure plantings are healthy and sufficiently watered, weeds are properly managed, sufficient mulch is in place until site is stabilized and plantings have become established.
- Conduct monthly site visits to ensure all disturbed earth remains stabilized and erosion or cutting of the streambank has not taken place. Any destabilized earth or active streambank erosion shall be repaired immediately upon discovery.
- Conduct annual inspections once streambank is stabilized and plants have become established.
- Immediately upon notice; repair any rills, gullies, or streambank cutting that may occur.
- Remove weeds and invasive plant species during each growing season. Naturally growing native vegetation should be left intact to promote stabilization of the streambank and surrounding area.
- Replace mulch as needed.
- Remove accumulated trash and debris weekly.
- Remove and replace dead and diseased plantings annually.
- Keep machinery and vehicles away from stabilized areas.

The contractor shall be responsible for the operation and maintenance of the streambank restoration and buffer project(s) until all features of the project have been successfully constructed to the specifications and design standards set forth by the Township Engineer. The Contractor shall remain responsible for operation and maintenance of the streambank restoration and buffer project(s) until 70% permanent stabilization has been achieved.

Once construction of the project(s) is complete and stabilization has occurred, the Township shall be responsible for long term implementation of all Operation and Maintenance procedures to ensure the streambank stabilization and buffer improvements remain operationally functional and physically consistent with the original design.

Bioretention BMPs and Retrofits

Operation and maintenance requirements for the bioretention projects include:

- Ensure disturbed areas are kept free of foot and/or vehicular traffic until full stabilization has occurred. Properly designed and installed Bioretention areas require some regular maintenance.
- While vegetation is being established, pruning and weeding may be required.

- Detritus may also need to be removed every year. Perennial plantings may be cut down at the end of the growing season.
- Mulch should be re-spread when erosion is evident and be replenished as needed. Once every 2 to 3 years the entire area may require mulch replacement.
- Bioretention areas should be inspected at least two times per year for sediment buildup, erosion, vegetative conditions, etc.
- During periods of extended drought, Bioretention areas may require watering.
- Trees and shrubs should be inspected twice per year to evaluate health.

The contractor shall be responsible for the operation and maintenance of the bioretention basin until all features of the project have been successfully constructed to the specifications and design standards set forth by the Township Engineer. The Contractor should provide a one-year 80% care and replacement warranty for all planting beginning after installation and inspection of all plants.

Once construction of the project(s) is complete, the Township shall be responsible for long term implementation of all Operation and Maintenance procedures to ensure the basin remains operationally functional and physically consistent with the original design.

APPENDIX A

Public Participation Documentation

Notice of Public Participation & Public Meeting Notice Published on Township Website (https://www.londonderrypa.org/announcements.php)



Notice of Public Participation & Public Meeting Notice from Patriot News (August 1, 2017)

	IA UP	Order Confirmat Ad Order Number 0008285				50
Customer LONDONDERRY TOWNSH	10	Payor Customer				
Account:29434		LONDONDERRY TOWNSHIP Account: 29434 LONDONDERRY TOWNSHIP			PO Number	
783 S GEYERS CHURCH RD,		783 S GEYERS CHURCH RD,			Sales Rep.	Marianna Aldridge
MIDDLETOWN PA 17057 USA		MIDDLETOWN PA 17057 USA			Order Taker	Marianna Aldridge
(717)944-1803		(717)944-1803			Order Source	Phone
(111)044-1000		(11)511 1000				1 Hone
					Special Pricing	
FAX:7179442405						
Itaylor@hrg-inc.com						
Tear Sheets 0		Not	mount	\$144.03		
Proofs 0			mount	\$0.00		
Affidavits 1			mount	\$144.03		
Blind Box		Payment		•		
Promo Type		Payment A		\$0.00		
Materials			nt Due	\$144.03		
Invoice Text						
		Ad Schedule				
Product	The Patriot News	Placement/Class	Main Legals	6		
# Inserts	1	POS/Sub-Class				
Cost	\$136.53	AdNumber				
Ad Type	PA CLS Legal Liner	Ad Size	1 X 29 I	i		
Pick Up #		Ad Attributes				
External Ad #		Color	<none></none>			
Production Method		Production Notes				
Run Dates Sort Text	NOTIC2500OFPUBLICPART	TICIPATIONANDPUBLICMEETINGFO	RCHESAP	PEAKEBAYPOLLU	TANTREDUCTIONP	LANLO
08/01/2017						
Product	PennLive.com	Placement/Class	Main Legals			
# Inserts		POS/Sub-Class	-			
Cost	\$2.50	AdNumber	00082858	365-01		
Ad Type	PA CLS Legal Liner	Ad Size	1 X 29 I	i i		
Pick Up #		Ad Attributes				
External Ad #		Color	<none></none>			
Production Method	AdBooker	Production Notes				
Run Dates Sort Text 08/01/2017	NOTIC2500OFPUBLICPART	TICIPATIONANDPUBLICMEETINGFO	RCHESAP	EAKEBAYPOLLU	TANTREDUCTIONP	LANLO

0008285865-01

Ad Content Proof

NOTICE OF PUBLIC PARTICIPATION AND PUBLIC MEETING FOR CHESAPEAKE BAY POLLUTANT REDUCTION PLAN

Londonderry Township hereby gives notice of the 30-day public comment period for its National Pollutant Discharge Elimination (NPDES) Stormwater Discharges from Small Municipal Separate Storm Sewer Systems (MS4) Pollutant Reduction Plan (PRP). Best management practices (BMPs) are proposed in the Plan to satisfy PRP requirements for the Chesapeake Bay and local stream impairments. The plan is available on the municipal website (http://londonderrypa.org) and a hard copy is available at the municipal office. The public is invited to review this document and provide written comments. The 30-day public comment period begins August 1, 2017 and ends August 31, 2017. The Plan will be discussed during the regularly scheduled municipal meeting on August 7, 2017 starting at 7 PM, at the municipal building.

LONDONDERRY TOWNSHIP BOARD OF SUPERVISORS REGULAR MEETING MINUTES August 7, 2017 7:00 P.M.

http://www.facebook.com/londonderrytownship www.londonderrypa.org

The Londonderry Township Board of Supervisors held their regularly scheduled meeting on Monday, August 7, 2017, at the Municipal Building, 783 S. Geyers Church Road, Middletown, Pennsylvania beginning at 7:00 p.m.

- PRESENT: Ronald Kopp, Chairman Anna Dale, Member Michael Geyer, Member Bart Shellenhamer, Member Jeff Burkhart, Code/Zoning Officer Andrew Kenworthy, Engineer Jim Diamond, Solicitor
- ABSENT: Mel Hershey, Vice Chairman Mike Johnson Sam Risteff
- ATTENDEES: Andy Brandt Tyler Erb Jamie Eberl, HRG Jason Maron Joe Sheehan Mr. & Mrs. Winters

Salute the Flag

Citizens Input - None

Approval of Minutes – July 3, 2017

Moved by Shellenhamer, seconded by Dale, the minutes of July 3, 2017 be approved. Motion carried.

Londonderry Township Board of Supervisors Regular Meeting August 7, 2017 Page Two

Manager's Report – Steve Letavic

The Manager requested approval of the following Resolution:

RESOLUTION 2017-6 FOR THE YEAR 2017

A RESOLUTION OF LONDONDERRY TOWNSHIP BOARD OF SUPERVISORS SUPPORTING THE APPLICATIONS OF LOCAL SHARE MUNICIPAL GRANTS FOR THE PURPOSES OF APPLYING FOR ADDITIONAL FUNDING TO APPLY TOWARDS THE EXTENSION OF A WATERLINE FROM NEWBERRY ROAD TO IRON MINE ROAD AND FOR IMPROVEMENETS TO THE RUGBY FIELD AT SUNSET PARK.

Moved by Geyer, seconded by Dale the Resolution be approved. Motion carried.

The Manager requested approval of the following Resolution:

RESOLUTION 2017-7 FOR THE YEAR 2017

A RESOLUTION OF LONDONDERRY TOWNSHIP BOARD OF SUPERVISORS SUPPORTING PENNSYLVANIA'S FIVE NUCLEAR ENERGY PLANTS

Moved by Shellenhamer, seconded by Dale the Resolution be approved. Motion carried.

Treasurer's Report

The Manager requested approval to pay the following expenditures for the month of July:

GENERAL FUND	\$ 178,488.57
GOLF COURSE FUND	\$ 136,509.81
LIQUID FUELS	\$ 1,653.34
ESCROW	-0-
LVFC	-0-
DEBT SERVICE	\$ 51,671.35
TOTAL	\$ 368,323.07

Moved by Dale, seconded by Geyer the expenditures for July 2017 be approved. Motion carried.

Londonderry Township Board of Supervisors Regular Meeting August 7, 2017 Page Three

Code/Zoning - Jeff Burkhart

Moved by Dale, seconded by Shellenhamer the entire \$25,000.00 bond from Chatham Creek, LLC for work related to the Hills of Waterford be released. Motion carried.

Moved by Shellenhamer, seconded by Geyer the course route and temporary street closures for the 2017 Grape Strides Race – a 4 mile loop – beginning and ending at the Vineyard and Brewery at Hershey, 598 Schoolhouse Road, on October 28, 2017 at 10:30 a.m. be approved as presented.

The Board requested that the residents and churches in the affected area be notified prior to the race in order to avoid any conflict. Motion carried.

Based upon information received from Grace Nguyen of Blakinger Thomas on behalf of Jon Landis, Alvin Horning and Shiloh Meadows LLC, the prospective purchasers of Geyers Mobile Home Park, the Board was informed that the group has decided against the purchase of Geyers Mobile Home Park. However, the current owner, Mr. Stauffer, contacted this office and asked what he should do at this time. The information that was submitted by the prospective purchasers will be provided to Mr. Stauffer and he intends to make a presentation to the Board, possibly at the next work session.

Jeff gave a brief update on the progress of several items of concern, i.e. stop signs, street lighting, street widths, as they pertain to the compliance agreement with Crestview Mobile Home Park.

Jeff reported on the progress made by the owner of Hi-Land Mobile Home Park. The playground equipment has been installed by Pine Creek Structures. In addition, it was noted that a first-class water treatment facility has been installed. A yearly permit will be forthcoming.

The Board questioned two zoning hearing signs: one posted on Route 230 and the other on Round Top Road.

Jeff responded that the sign on 230 across the creek from the property formerly owned by Dr. Swartz is owned by a gentleman who wishes to raise beef cattle. The property is a residential use which requires a special exception. It is believed that he meets the criteria for a special exception for keeping the farm animal. Londonderry Township Board of Supervisors Regular Meeting August 7, 2017 Page Four

The other sign is located at the intersection of Round Top Road and Waltonville Rd. and involves a request to establish a licensed massage parlor. The owner of the business does not live in the adjoining home, but wishes to operate her business in the small shop next to the home, which is next to a car repair shop and previously had been a landscape business and a small metal shop. Therefore, this is not a home occupation but is simply trading one non-conforming use for another non-conforming use.

MS-4 Environmental Department - Tyler Erb

Tyler reported that two workshops, which were part of a mini grant through DEP's Educational Series, have been completed and two more are scheduled for August 19th (Wildlife Corridors and Habitat Restoration) and August 26th (Green Cleaning).

Tyler also reported on the following:

<u>Private BMPs</u> – Inspections were completed on all private BMPs (Best Maintenance Practices). Working on confirming Love's Truck Stop's BMP matches what was originally designed. It will then be submitted to Jamie Ebrel from HRG for inclusion in the Annual Report.

Annual Report – The annual report was submitted to DEP.

<u>Stream Walks</u> – Stream walks will be starting next month. A "Notice of Intent to Enter" letter has been created and is currently displayed on the Londonderry Webpage as well as Facebook. In the beginning, I will be prioritizing urbanized areas, but I plan to walk all the streams in the Township.

<u>Swatara Creek Buffer</u> – Steve and I are working on a plan for reducing the maintenance of the buffer, considering meadow mixes, etc.

<u>CBPRP</u> (Chesapeake Bay Pollution Reduction Plan) – Tyler, along with Jamie Ebrel from HRG, gave a presentation on the Chesapeake Bay Pollution Reduction Plan. The Plan is currently on the web site for public comment until the end of August and dictates the requirements that Londonderry must meet for the next Permit Cycle.

Londonderry Township Board of Supervisors Regular Meeting August 7, 2017 Page Five

Public Works Report – Andy Brandt

A report containing a list of work done in the month of July and work planned for the month of August was presented and is on file.

A discussion was held involving the water problems occurring in the area of Woodcrest/Londonderry Estates, Steinruck Road, Ridge Road and the Hills of Waterford and suggestions/comments were presented.

Chairman Kopp commended the Public Works Department for the work performed by the Department on Beagle Road. He wished to inform the Board that their efforts resulted in a substantial savings for the Township.

Golf Course and Bar Grill Report

The Manager explained that Sam and Mike could not be present this evening, but he would forward their reports to the Board.

Engineer's Report – Andrew Kenworthy No report.

Solicitor's Report – Jim Diamond No report.

EMA Report – Les Gilbert No Report

New Business - None

Old Business - None

Executive Session - None

Londonderry Township Board of Supervisors Regular Meeting August 7, 2017 Page Six

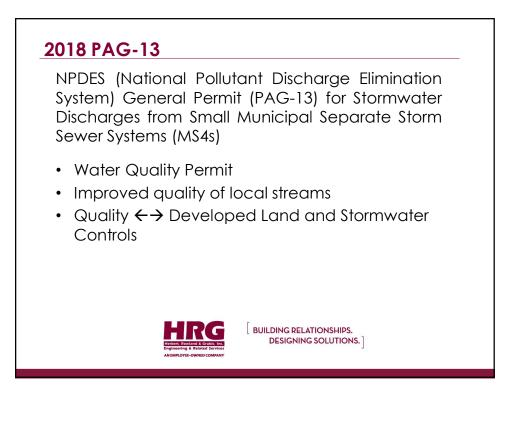
Supervisor Shellenhamer reported on the following:

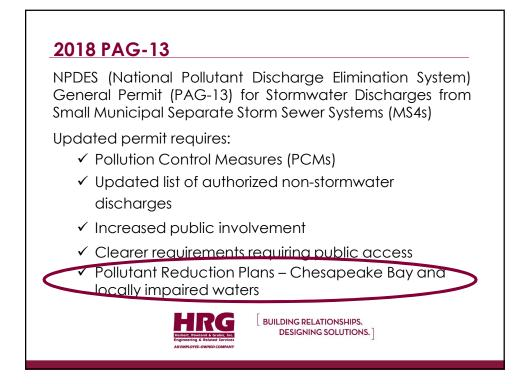
- (1) The TMI golf outing was held on Friday, August 4, 2017 at Sunset Golf Course. There were several (very good) comments made on the renovations and the condition of the course. In addition, TMI presented a \$40,000 check to the Londonderry Volunteer Fire Company.
- (2) Supervisor Shellenhamer stated he formulated a press release to PennLive and the Press and Journal regarding the Township's support for the continuance of the power plant.

Supervisor Geyer questioned whether there was anything that could be done regarding the intersection of Route 230 and S. Deodate Road. Apparently the trucks are following their GPS devices to Conewago Industrial Park and are making a wrong turn onto S. Deodate Road. The problem occurs when they attempt to make the turn from S. Deodate Road onto Route 230, causing major backup of traffic on the highway. It was suggested that a traffic study might be a possibility. It was also recommended that Steve, Jeff and Andrew work with PennDOT in an attempt to alleviate the situation by either the installation of signs or forbidding truck traffic on S. Deodate Road.

Moved by Shellenhamer, seconded by Dale to adjourn the meeting at 8:30 p.m. Motion carried.







Pollutant Reduction Plans 2018 PAG-13

Appendix D

- Estimate existing sediment (TSS), Total Phosphorus (TP), and Total Nitrogen (TN) loads to the Chesapeake Bay
- Identify BMPs to reduce pollutant loads by 10%, 5% and 3% respectively within 5 years*

Appendix E

- Estimate existing TSS, TP, TN loads to locally impaired waters
- Identify BMPs to reduce pollutant loads by 10%, 5% and 3% respectively within 5 years*

*Presumptive approach in which a 10% sediment reduction is assumed to also result in a 5% TP reduction and a 3% TN reduction.



[BUILDING RELATIONSHIPS. DESIGNING SOLUTIONS.]



Chesapeake Bay Watershed

• Includes all Urbanized Area (UA) within Township (hatched area)

SWATARA

HIGHSPIR

STEEL TON

Laurel Ru

7

Swatara Creek-Susquehanna Rive

CONEWA

Conewago Creek Watershed


- Lynch Run (TSS) •
- Conewago Creek (TSS, Nutrients) ٠ Unnamed Tribs to • Conewago Creek (TSS, Nutrients)

Swatara Creek – Susquehanna River Watershed

- Iron Run (TSS)
- Unnamed Tributaries to Swatara Creek (TSS)

Laurel Run – Susquehanna River Watershed

• No local impairments

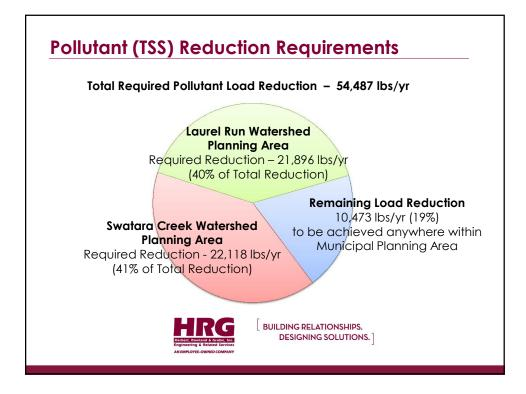


Township UA (2010 US C 2,113 acres	Census)	
UA Land Use (PADEP) 16% Impervious / 8	34 % Perviou	S
Dauphin County Develo 1,999.14 lbs/ac/yr	-	.oading Rates (PADEP) s) / 299.62 lbs/ac/yr (Perviou
Baseline Pollutant Lo	ading	
Baseline Pollutant Loo Planning Area	ading UA (acres)	Pollutant Load TSS (lbs/yr)
	UA	
Planning Area	UA (acres)	TSS (lbs/yr)

Existing Pollutant Loading Sediment (TSS) • Loose particles of clay, silt and sand Generated by natural weathering, • accelerated erosion from development, and resuspension of previously eroded sediments stored in stream corridors. Excess TSS affects stream flows, ٠ degrades water quality, and negatively affects local and downstream habitats. Sediment Measurement - "lbs/yr" • Mass per unit area per unit time • Model-based measure of water quality Not a literal pounds removed • Chesapeake Bay (2011) Sediment transported after Hurricane Irene & T.S. Lee BUILDING RELATIONSHIPS.

Parsed Areas)(<u>Exi</u>	sting BMPs					
PennDOT / PA Turnpike			installed structura					
Direct Discharge Areas Areas that drain directly to a waterway without entering the Township MS4. BMPs located within the UA that provide water quality benefit.								
Adjusted Pollutant Loading								
Planning Area UA Pollutant Pollutant Local (acres) Load Reduction G TSS (lbs/yr) TSS (lbs/yr) TSS (lbs/yr)								
CBPRP	1,226	544,872	54,487					
Conewago Creek PRP	472	218,956	21,896					
Swatara Creek PRP 589 221,184 22,118								

DESIGNING SOLUTIONS.



Site	ВМР Туре	Planning Area	Drainage Area (acres)	Length (ft)	TSS Load Reduction (lbs/yr)
	Bioswale A		8	350	3,658
Former Davis	Bioswale B	CBPRP/	10	350	4,572
Greenhouse	Stream Restoration (Conewago Creek)	Conewago Creek	n/a	1,000	44,880
Township Fire Station	Detention Basin Retrofit	CBPRP/ Swatara Creek	1	n/a	1,157
Hills of Waterford	Detention Basin Retrofit	CBPRP/ Swatara Creek	1	n/a	3,009
Total (Conev	vago Creek Plannir	ng Area)			53,110
Total (Laurel	Run Planning Are	a)			4,166
Total (CBPRP	Planning Area)				57,276

Proposed BMPs

Former Davis Greenhouse Site

Bioswales (2) – shallow trenches with amended soil media to facilitate infiltration, native plantings for additional filtration

Stream Restoration (1,000 ft) – Evaluate 3,000 ft stretch of Conewago Creek for restoration sites

- Structural repairs stabilization of eroded areas
- In-stream measures calming measures (rock vanes, wing deflectors) to decrease velocity
- **Riparian Buffer Improvements** removal of invasive species, installation of native plantings





BUILDING RELATIONSHIPS. DESIGNING SOLUTIONS.

Proposed BMPs

Detention Basin Retrofits

Stormwater Detention Basins – designed to temporarily detain runoff and discharge at a controlled rate, offers limited water quality benefit.

Basin Retrofit – addition of amended soil media (sand, soil, and organic material mix) and native vegetation to existing detention basin promotes infiltration and increases the basins ability to treat runoff and improve water quality.



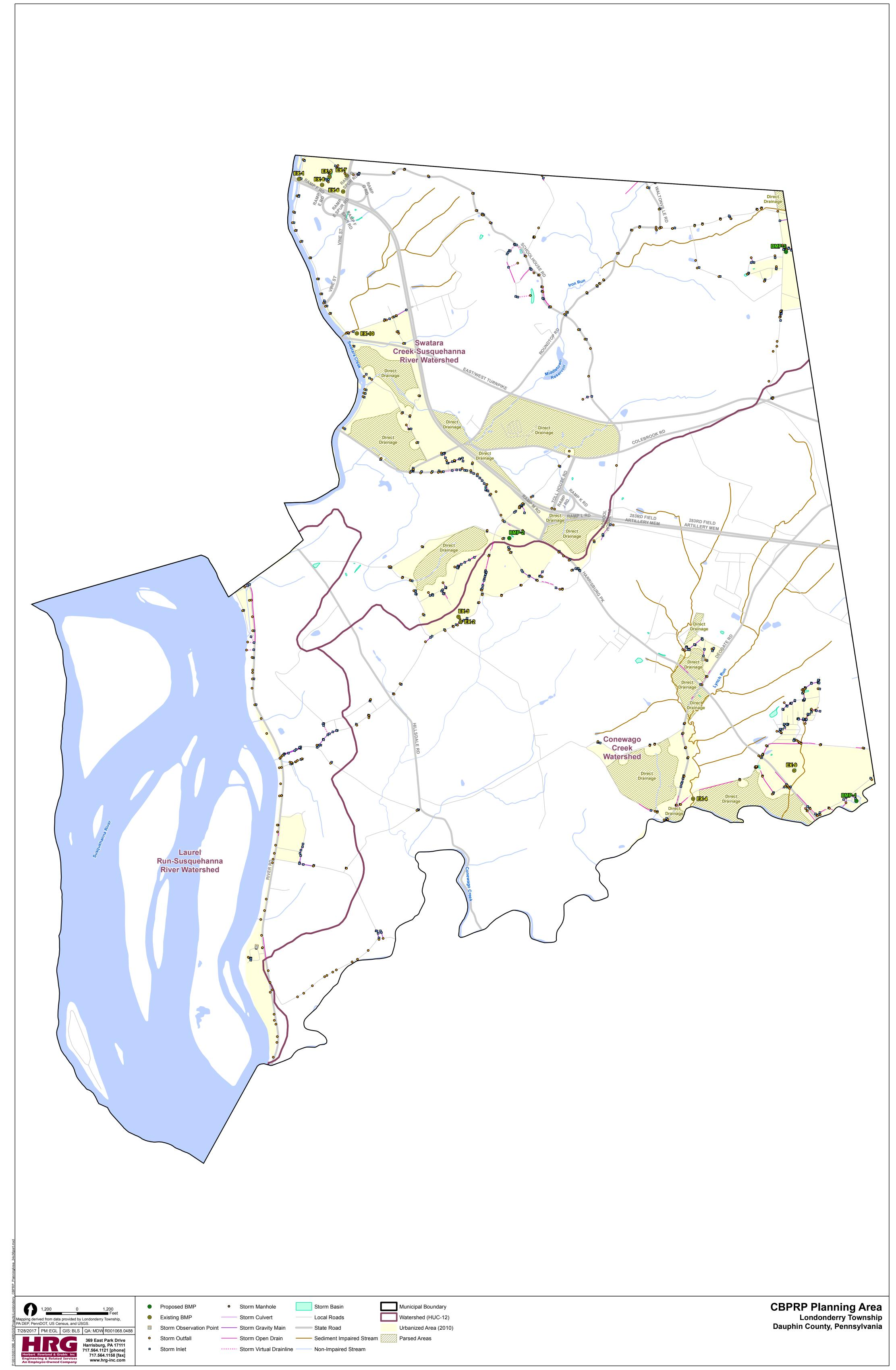
Timeline• Public comment periodAug 1.31, 2017• Revise reportSept 1.14 2013• Submit reportSept 15, 2017• ImplementationStart in 2018 when permit is approved• Complete in 2023 (5 years)Preliminary cost estimate: \$290,000• Destions?Submit cost estimate: \$290,000

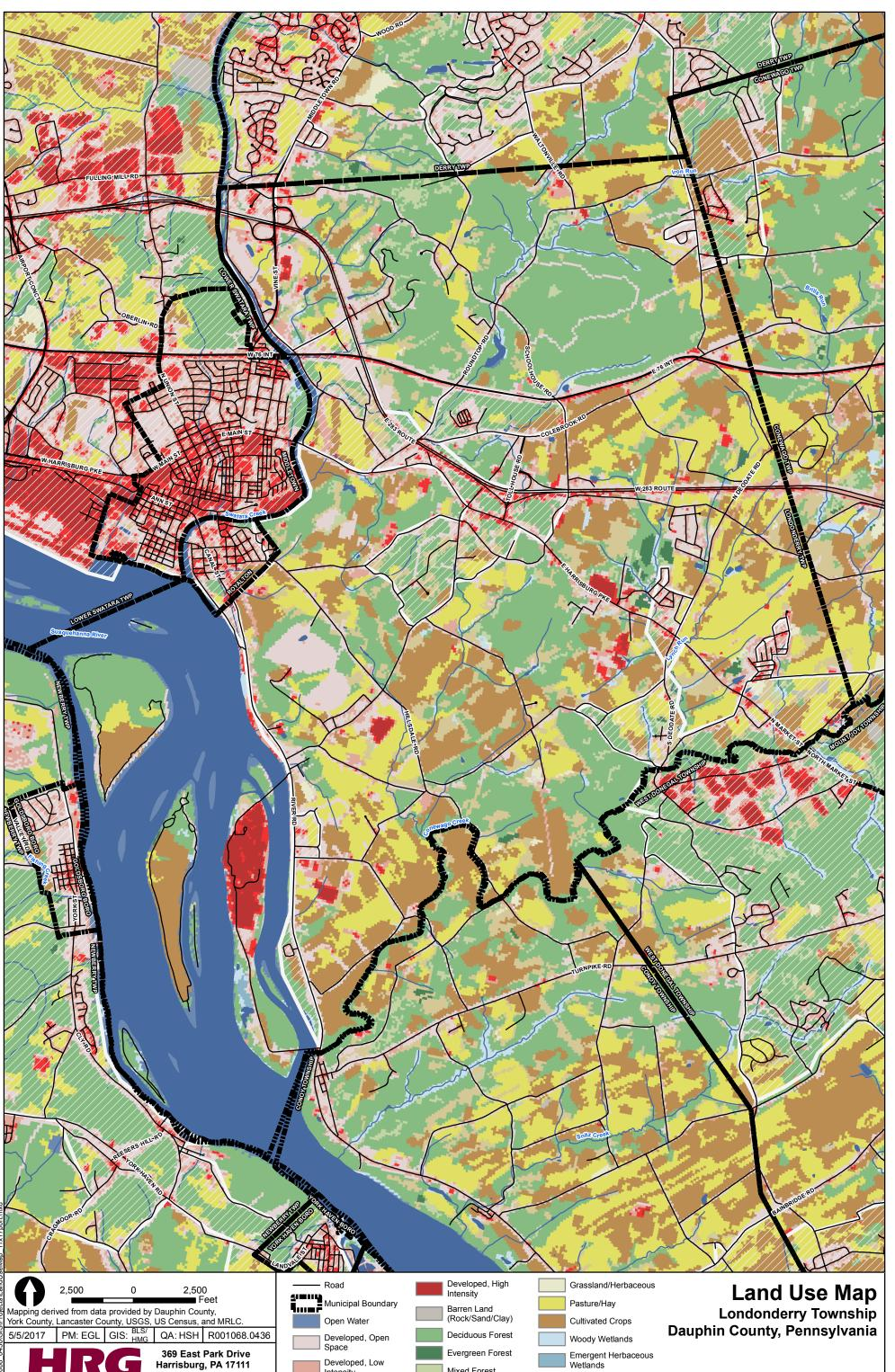
Public Comments Received & Record of Consideration

N/A - No public comments were received during the comment period



Mapping





	2,500	0	2,50 F	0 Feet
	rived from data , Lancaster Co	ounty, USGS,		
5/5/2017	PM: EGL	GIS: ^{BLS/}	QA: HSH	R001068.0436
Engine	t. Rowland & G eering & Relate ployee-Owned	irubic, Inc. ed Services	Harrisburg 717.564.11 717.564	

Developed, Low Intensity Developed, Medium Intensity

Mixed Forest Shrub/Scrub

Urban Areas (2010)

APPENDIX C

PADEP Municipal MS4 Requirements Table

Dauphin County PAG133547 LONDONDERRY TWP PAG133547 LOWER PAXTON TWP PAG133643	So S				
	Kes Ko				
	Kes k		Unnamed Tributaries to Conewago Creek	Appendix E-Organic Enrichment/Low D.O. (4a)	Other Habitat Alterations (4c)
	Yes			Appendix E-Siltation (5)	
	ćes		Iron Run	Appendix E-Siltation (5)	
	es s		Susquehanna River	Appendix C-PCB (5)	
	Kes Kes		Conewago Creek	Appendix E-Nutrients, Siltation, Suspended Solids (4a)	
	Yes		Chesapeake Bay Nutrients/Sediment	Appendix D-Nutrients, Siltation (4a)	
	Kes		Lynch Run	Appendix E-Siltation (4a)	Cause Unknown, Turbidity (4a)
		TMDL Plan			
			Slotznick Run		Cause Unknown (5)
			Asylum Run	Appendix B-Pathogens (5)	Water/Flow Variability (4c)
			Spring Creek		Cause Unknown (5)
			Susquehanna River	Appendix C-PCB (5)	
			Paxton Creek TMDL	TMDL Plan-Siltation, Suspended Solids (4a)	
			Paxton Creek	Appendix B-Pathogens (5)	Other Habitat Alterations, Water/Flow Variability (4c)
			Nyes Run	Appendix B-Pathogens (5)	
			Unnamed Tributaries to Nyes Run		Flow Alterations, Other Habitat Alterations (4c)
			Chesapeake Bay Nutrients/Sediment	Appendix D-Nutrients, Siltation (4a)	
LOWER SWATARA TWP PAG133543	No				
			Susquehanna River	Appendix C-PCB (5)	
			Chesapeake Bay Nutrients/Sediment	Appendix D-Nutrients, Siltation (4a)	
			Burd Run		Cause Unknown (5)
			Unnamed Tributaries to Sherman Creek	Appendix E-Siltation (5)	Other Habitat Alterations (4c)
			Unnamed Tributaries to Susquehanna River	Appendix E-Siltation (5)	Cause Unknown (5), Other Habitat Alterations (4c)
MIDDLE PAXTON TWP PAG133688*	Yes	сs	Chesapeake Bay Nutrients/Sediment	Appendix D-Nutrients, Siltation (4a)	
			Susquehanna River	Appendix C-PCB (5)	
MIDDLETOWN BORO PAG133645	No				
			Unnamed Tributaries to Susquehanna River	Appendix E-Siltation (5)	Other Habitat Alterations (4c)
			Unnamed Tributaries to Sherman Creek	Appendix E-Siltation (5)	Other Habitat Alterations (4c)
			Susquehanna River	Appendix C-PCB (5)	
			Chesapeake Bay Nutrients/Sediment	Appendix D-Nutrients, Siltation (4a)	
PAXTANG BORO PAG133554	No		Susquehanna River	Appendix C-PCB (5)	
			Unnamed Tributaries to Spring Creek	Appendix E-Siltation (5)	
			Spring Creek		Cause Unknown (5)
			Chesapeake Bay Nutrients/Sediment	Appendix D-Nutrients, Siltation (4a)	

Revised 6/26/2017

C-3 Page 70 of 160

	:			
MS4 Name	Number	HUC 12 Name	Impaired Downstream waters or Applicable IMUL Name	Kequirement(s)
Dauphin County				
CONEWAGO TWP	PAG133621			
		Conewago Creek, Laurel Run-Susquehanna River	Chesapeake Bay Nutrients/Sediment, Conewago Creek	Appendix D-Siltation/Nutrients, Appendix E-Nutrients, Siltation, Suspended Solids
		Conewago Creek	Conewago Creek	Appendix B-Pathogens
		Spring Creek, Swatara Creek-Susquehanna River	Chesapeake Bay Nutrients/Sediment, Iron Run, Spring Creek	Appendix D-Siltation/Nutrients, Appendix E-Nutrients, Siltation, Suspended Solids
DAUPHIN BORO	PAG133550	Cove Creek-Susquehanna River, Laurel Run-Susquehanna River	Susquehanna River	Appendix C-PCB
		Cove Creek-Susquehanna River, Laurel Run-Susquehanna River, Stony Creek	Chesapeake Bay Nutrients\Sediment	Appendix D-Siltation/Nutrients
DERRY TWP	PAG133637			
		Laurel Run-Susquehanna River	Chesapeake Bay Nutrients/Sediment, Susquehanna River	Appendix C-PCB, Appendix D-Siltation/Nutrients
		Spring Creek, Swatara Creek-Susquehanna River	Chesapeake Bay Nutrients/Sediment, Iron Run, Spring Creek, Unnamed Tributaries to Swatara Creek	Appendix D-Siltation/Nutrients, Appendix E-Siltation
EAST HANOVER TWP	PAG133551	Bow Creek-Swatara Creek, Manada Creek, Swatara Creek-Susquehanna	Bow Creek, Chesapeake Bay Nutrients/Sediment, Manada Creek, Raccoon Creek, Unnamed Tributaries to Bow Creek, Unnamed Tributaries to Manada Creek, Unnamed Tributaries to Raccoon Creek	Appendix B-Pathogens, Appendix D-Siltation/Nutrients, Appendix E-DO/BOD, Nutrients, Siltation
		Bow Creek-Swatara Creek	Bow Creek, Raccoon Creek, Unnamed Tributaries to Bow Creek	Appendix C-Priority Organics, Appendix E-DO/BOD, Nutrients, Siltation
HARRISBURG CITY	PAI133524	Laurel Run-Susquehanna River, Paxton Creek, Spring Creek	Asylum Run, Paxton Creek, Unnamed Tributaries to Spring Creek, Wildwood	Appendix E-Nutrients, Siltation, Suspended Solids
			Lake	
		Cove Creek-Susquehanna River, Laurel Run-Susquehanna River, Paxton Creek, Spring Creek	Asylum Run, Chesapeake Bay Nutrients/Sediment, Paxton Creek, Paxton Creek TMDL, Unnamed Tributaries to Spring Creek, Wildwood Lake	Appendix D-Siltation/Nutrients, Appendix E-Nutrients, Siltation, Suspended Solids, TMDL Plan-Siltation, Suspended Solids
			Asylum Run, Chesapeake Bay Nutrients/Sediment, Paxton Creek, Paxton Creek TMDL, Unnamed Tributaries to Spring Creek, Wildwood Lake	Appendix D-Siltation/Nutrients, Appendix E-Nutrients, Siltation, Suspended Solids, TMDL Plan-Siltation, Suspended Solids
		Cove Creek-Susquehanna River, Laurel Run-Susquehanna River	Susquehanna River	Appendix C-PCB
		Laurel Run-Susquehanna River, Paxton Creek	Asylum Run, Paxton Creek, Paxton Creek TMDL	Appendix B-Pathogens, TMDL Plan-Siltation, Suspended Solids
HIGHSPIRE BORO	PAG133544	Laurel Run-Susquehanna River	Chesapeake Bay Nutrients\Sediment, Susquehanna River	Appendix C-PCB, Appendix D-Siltation/Nutrients
HUMMELSTOWN BORO	PAG133556	Swatara Creek-Susculatanna River	Chesanaska Rav Ni triants/Sediment	Annandiv D. Siltation (NI triants
		Laurel Run-Susquehanna River	Chesapeake Bay Nutrients/Sediment	Appendix D-Siltation/Nutrients
LONDONDERRY TWP	PAG133547	Hartman Run-Sussuuehanna River	Chesaneake Bav Nutrients/Sediment, Suscuehanna River	Annendix C-PCR Annendix D-Sillation/Nutrients
		Swatara Creek-Susquehanna River	Chesapeake Bay Nutrients/Sediment, Iron Run, Unnamed Tributaries to Swatara Creek	Appendix D-Siltation/Nutrients, Appendix E-Nutrients, Organic Enrichment/Low D.O., Siltation, Suspended Solids
		Conewago Creek, Laurel Run-Susquehanna River	Chesapeake Bay Nutrients/Sediment, Conewago Creek, Lynch Run, Unnamed Tributaries to Conewago Creek	Appendix D-Siltation/Nutrients, Appendix E-Nutrients, Organic Enrichment/Low D.O., Siltation, Suspended Solids
		Laurel Run-Susquehanna River	Susquehanna River	Appendix C-PCB

Page 49 of 112

C-3

APPENDIX D

Existing Pollutant Load Reduction Calculations

Appendix D – Table 1A: Existing Pollutant Load Calculation Summary, CBPRP Planning Area

Dianning Area		Ur	banized Ar	ea*			Rate TSS** ac/yr)	Total Load
Planning Area	UA (acres)	% Imperv.	% Pervious	Imperv. (acres)	Pervious (acres)	Imperv.	Pervious	TSS (lb/yr)
Londonderry Twp. CBPRP	2,112.7	16%	84%	338.0	1,774.7	1999.14	299.62	1,207,4 99
Parsed Areas (State Roads)	134.5	n/a	n/a	58.3	76.2	1999.14	299.62	139,259
Parsed Areas (Direct Drainage)	752	16%	84%	120.4	631.9	1999.14	299.62	429,932
Existing BMPs	n/a	n/a	n/a	n/a	n/a	n/a	n/a	93,436
Adjusted Baseline Total	1,226							544,872

*PADEP - Statewide MS4 Land Cover Estimates

**PADEP PRP Instructions - Attachment B, Developed Land Loading Rates for PA Counties

Appendix D – Table 1B: Existing Pollutant Load Calculation Summary, Conewago Creek PRP Planning Area

Planning Aroa		Ur	banized Ar	ea*			ng Rate b/ac/yr)	Total Load
Planning Area	UA (acres)	% Imperv.	% Pervious	Imperv. (acres)	Pervious (acres)	Imperv.	Pervious	TSS (lb/yr)
Conewago Creek	839.1	16%	84%	134.3	704.8	1999.14	299.62	479,582
Parsed Areas (State Roads)	90.3	n/a	n/a	23.6	66.7	1999.14	299.62	67,120
Parsed Areas (Direct Drainage)	276.9	16%	84%	44.3	232.6	1999.14	299.62	158,260
Existing BMPs	n/a	n/a	n/a	n/a	n/a	n/a	n/a	35,246
Adjusted Baseline Total	472							218,956

*PADEP - Statewide MS4 Land Cover Estimates

**PADEP PRP Instructions - Attachment B, Developed Land Loading Rates for PA Counties

Appendix D – Table 1C: Existing Pollutant Load Calculation Summary, Swatara Creek PRP Planning Area

		Ur	banized Ar	ea*			tate TSS ** ac/yr)	Total Load
Planning Area	UA (acres)	% Imperv.	% Pervious	Imperv. (acres)	Pervious (acres)	Imperv.	Pervious	TSS (lb/yr)
Swatara Creek	1104.6	16%	84%	176.7	927.8	1999.14	299.62	631,315
Parsed Areas (State Roads)	41	n/a	n/a	40.1	0.4	1999.14	299.62	80,269
Parsed Areas (Direct Drainage)	475	16%	84%	76.1	399.3	1999.14	299.62	271,672
Existing BMPs	n/a	n/a	n/a	n/a	n/a	n/a	n/a	58,190
Adjusted Baseline Total	589							221,184

*PADEP - Statewide MS4 Land Cover Estimates

**PADEP PRP Instructions - Attachment B, Developed Land Loading Rates for PA Counties

Appendix D – Table 2A: Parsed Area Load Reductions –PennDOT/PA Turnpike, CBPRP Planning Area

Parsed Area	UA Length (ft)	Roadway Width (ft)	Right-of- Way Width (ft)	UA (d	acres)		Rate TSS* ıc/yr)	Total Load TSS (lb/yr)
		Imperv.	Pervious	Imperv.	Pervious	Imperv.	Pervious	(
PA Turnpike	4,140	96	100	9.1	9.5	1,995.1	299.62	21,051.2
I-283	14,520	48	202	16.0	66.7	1,996.1	299.62	51,912.9
E Harrisburg Pike	16,437	24	0	9.1	0	1,997.1	299.62	18,086.5
Deodate Road	7,300	22	0	3.7	0	1,998.1	299.62	7,366.9
River Road	19,150	24	0	10.6	0	1,999.1	299.62	21,092.9
Toll House Road	1,128	60	0	1.6	0	1,999.1	299.62	3,106.1
Colebrook Road	8,530	20	0	3.9	0	1,999.1	299.62	7,829.5
Roundtop Road	2,700	20	0	1.2	0	1,999.1	299.62	2,478.3
Schoolhouse Road	1,110	23	0	0.6	0	1,999.1	299.62	1,171.7
Vine St	1,500	75	0	2.6	0	1,999.1	299.62	5,163.1
Total								139,259

*PADEP PRP Instructions - Attachment B, Developed Land Loading Rates for PA Counties

Appendix D – Table 2B: Parsed Area Load Reductions –PennDOT, Conewago Creek PRP Planning Area

Parsed Area	UA Length	Roadway Right-of- Width (ft) Way Width (ft)		UA (d	acres)	Loading (lb/c	Total Load TSS	
	(ft)	Imperv.	Pervious	Imperv.	Pervious	Imperv.	Pervious	(lb/yr)
I-283	14,520	48	200	16.0	66.7	1,996.1	299.62	51,912.9
E Harrisburg Pike	7,125	24	24	3.9	0	1,997.1	299.62	7,840.0
Deodate Road	7,300	22	14	3.7	0	1,998.1	299.62	7,366.9
Total								67,120

*PADEP PRP Instructions - Attachment B, Developed Land Loading Rates for PA Counties

Appendix D – Table 2C: Parsed Area Load Reductions –PennDOT/PA Turnpike, Swatara Creek PRP Planning Area

Parsed Area	UA Length (ft)	Roadway Width (ft)	Right-of- Way Width (ft)	UA (c	acres)	Loadir TSS* (Ib	Total Load TSS	
	(יי)	Imperv.	Pervious	Imperv.	Pervious	Imperv.	Pervious	(lb/yr)
PA Turnpike	4,140	96	100	9.1	0.2	1,995.1	299.62	18,269.6
I-283	14,520	48	202	16.0	0.2	1,996.1	299.62	32,004.9
E Harrisburg Pike	Harrisburg Pike 9,312 2		0	5.1	0.0	1,997.1	299.62	10,246.5
Toll House Road	1,128	60	0	1.6	0.0	1,999.1	299.62	3,106.1
Colebrook Road	8,530	20	0	0 3.9 0.0 1,999.1	0.0	1,999.1	299.62	7,829.5
Roundtop Road	2,700	20	0	1.2	0.0	1,999.1	299.62	2,478.3
Schoolhouse Road	1,110	23	0	0.6	0.0	1,999.1	299.62	1,171.7
Vine St	Vine St 1,500 75		0	2.6	0.0	1,999.1	299.62	5,163.1
Total								80,269

*PADEP PRP Instructions - Attachment B, Developed Land Loading Rates for PA Counties

Appendix D – Table 3: Parsed Area Load Reductions – Direct Discharge Areas by Planning Area

		Urba	nized Ar	ea			Rate TSS* 1c/yr)	Total Load TSS
Planning Area	Direct Discharge Acres	% Imperv.	% Perv.	Imperv. (acres)	Perv. (acres)	Imperv.	Perv.	(lb/yr)
Conewago Creek PRP	276.9	16%	84%	44.3	232.6	1999.14	299.62	158,260
Swatara Creek PRP	53.4	16%	84%	76.1	399.3	1999.14	299.62	271,672
CBPRP	752.2	16%	84%	120.4	631.9	1999.14	299.62	429,932

*PADEP PRP Instructions - Attachment B, Developed Land Loading Rates for PA Counties

Appendix D – Table 4: Baseload Reduction for Previously Installed BMPs

BMP ID	ВМР Туре	BMP Location	Planning Area	Size (acre)	Drainage	Urbanized Area*				Loading Rate TSS** (Ib/ac/yr)		Pollutant Loading	BMP	Load Reduction	
				/ length (ft)	Area (acres)	% Imperv.	% Pervious	Imperv. (acres)	Pervious (acres)	Imperv.	Pervious	TSS (lb/yr)	Efficiency	TSS (Ib/yr)	
Township	-Owned/Maintained Properties														
Ex-1	Riparian Buffer (Only UA section)	Swatara Creek Buffer	Swatara Creek	5.17	50	16%	84%	8.00	42.00	1999.1	299.62	28,577.2	50%	14,289	
Ex-2	Rain Garden	Municipal Bldg. Rain Garden	Conewago Creek	0.07	1.5	16%	84%	0.24	1.26	1999.1	299.62	857.3	90%	772	
Ex-3	7 Rain Barrels (all roof runoff)	Municipal Bldg. Rain Barrels	Conewago Creek	n/a	0.11	100%	0%	0.11	0.00	1999.1	299.62	210.4	100%	210	
Private B	MPs							-							
Ex-4	Lynch Run Stream Restoration	S Hertzer Run	Conewago Creek	700	n/a	n/a	n/a	n/a	n/a	n/a	n/a	n/a	44.88	31,416	
EX-4	Lynch Run Buffer Restoration	S Hertzer Run	Conewago Creek	0.48	5.5	16%	84%	0.88	4.62	1999.1	299.62	3,143.5	50%	1,572	
Ex-5	Dry Detention Basin 1	Love's Travel Stops			0.5	3.91	16%	84%	0.63	3.28	1999.1	299.62	2,234.7	60%	1,341
Ex-6	Dry Detention Basin 2		Swatara Creek	0.12	2.05	16%	84%	0.33	1.72	1999.1	299.62	1,171.7	60%	703	
Ex-7	Dry Detention Basin 3	-		0.06	1.56	16%	84%	0.25	1.31	1999.1	299.62	891.6	60%	535	
Ex-8	Infiltration Trenches	Analytical Labs	Swatara Creek	0.04	1.58	16%	84%	0.25	1.33	1999.1	299.62	903.0	80%	722	
Ex-9	Dry Detention Basin	Gruber	Conewago Creek	0.15	3.72	16%	84%	0.60	3.12	1999.1	299.62	2,126.1	60%	1,276	
F 10	Stream Restoration	PA Turnpike	Swatara Creek	625	n/a								44.88	28,050	
Ex-10	Wetland Mitigation	PA Turnpike	Swatara Creek	2	36.6	16%	84%	5.86	30.74	1999.1	299.62	20,918.5	60%	12,550	
Total		1	1											93,436	

*PADEP - Statewide MS4 Land Cover Estimates

**PADEP PRP Instructions - Attachment B, Developed Land Loading Rates for PA Counties

***PADEP - BMP Effectiveness Values

APPENDIX E

Proposed BMP Pollutant Load Reduction Calculations

Appendix E – Table 1: Proposed BMPs

BMP ID	ВМР Туре	Planning Area Lat						Urbanized Area				Loading Rate TSS (Ib/ac/yr)		ВМР	Load Reduction
					length (ft)	Area (acres)	% Imperv.	% Pervious	Imperv. (acres)	Pervious (acres)	Imperv.	Pervious	(lb/yr)	Efficiency***	TSS (lb/yr)
	Bioswale A Restoration		40.16754	-76.638351	800	8	16%	84%	1.28	6.72	1,999.1	299.62	4,572.3	80%	3,658
BMP-1	Bioswale B Restoration	CBPRP/ Conewago Creek PRP			800	10	16%	84%	1.60	8.40	1,999.1	299.62	5,715.4	80%	4,572
	Conewago Creek Stream Restoration				1,000	n/a	n/a	n/a	n/a	n/a	n/a	n/a	n/a	44.88 lb/ft	44,880
BMP-2	Basin Retrofit	CBPRP/ Swatara Creek	40.190520	-76.690816	0.05	2.5	16%	84%	0.40	2.10	1,999.1	299.62	1,428.9	90%	1,157
BMP-3	Basin Retrofit	CBPRP/ Swatara Creek	40.225107	-76.657813	0.04	6.5	16%	84%	1.04	5.46	1,999.1	299.62	3,715.0	90%	3,009
Total	Total 57,276														

*PADEP - Statewide MS4 Land Cover Estimates

**PADEP PRP Instructions - Attachment B, Developed Land Loading Rates for PA Counties

***PADEP - BMP Effectiveness Value